

## **Public Works**

2525 13th Street • Boulder, Colorado 80304 • Tel: 303-441-3900 Mailing Address: P.O. Box 471 • Boulder, Colorado 80306 • www.BoulderCounty.org

January 9, 2023

TO: Board of County Commissioners

FROM: Jeff Maxwell, Director

RE: 2022 Annual Highway Users Tax Fund (HUTF) Report to Colorado DOT

Boulder County Public Works has prepared the attached Highway Users Tax Fund (HUTF) annual submission form for Commissioner review, approval, and signature. The HUTF program requires each Colorado jurisdiction to update the CDOT database on number, length, and width of roads maintained by the jurisdiction on December 31 of each year. Reported mileage and widths are used to determine the amount of HUTF funds distributed for the following year.

The attached form shows a total of 630.255 miles of eligible roads as of 2022 for which the County has maintenance responsibility.

## Changes to Boulder County Reported HUTF Mileage (2022 to 2023)

Miles	
-1.00	Annexation of Quicksilver Rd by the City of Longmont
-0.24	Annexation of Sunset St by the City of Longmont
-1.24	TOTAL reduction in County-owned and maintained miles (-0.20% reduction)

Though property annexations did occur in 2022 by the City of Lafayette, City of Boulder, and the Town of Erie, those annexations did not include any Boulder County owned roads. Additionally, not all annexations by the City of Longmont affected any Boulder County owned roads.

The attached signature sheet confirms the mileage and subsequent total HUTF eligibility reports that is submitted to CDOT electronically. The sheet itself is an output of the CDOT website that tracks HUTF eligibility for each jurisdiction in Colorado.

CDOT has requested the signed sheets by end-of-day on February 1, 2023. Please return to Public Works, attention Dave Watson.

## **ACTION RECOMMENDED**

THE PUBLIC WORKS DEPARTMENT RECOMMENDS THAT THE BOARD OF COUNTY COMMISSIONERS EACH SIGN THE ATTACHED BOULDER COUNTY SIGNATURE SHEET TO AFFIRM THE COUNTY'S INVENTORY OF HUTF-ELIGIBLE ROADWAYS.

Jeff Maxwell

January 4, 2023

### Total network miles from 2021 HUTF report

631.495

Total 2022 Net Miles of Road Adjustments

(1.240)

Total network miles for 2022 HUTF report

630.255

% of Total Change in Square Ft.

### Summary of Changes to Boulder County HUTF

#### **Annexed Roads**

			Surface Area (reduction in		
Road Name	Length (mi.)	Width (ft.)	HUTF; ft^2)	Annexed to:	
Quicksilver Rd	(1.00)	24	(126,720)	City of Longmont	
Sunset St	(0.24)	24	(30,413)	City of Longmont	
Total	(1.24)		(157,133)		


#### **Records Correction**

		Surface Area		
		(increase in		
Length (mi.)	Width (ft.)	HUTF; ft^2)	Data Adjustment:	
			Boston Ave (annexed)	
			surface area miscalculated.	
			No affect to HUTF report	
		(26,606)	with CDOT.	
-		(26,606)		
	Length (mi.)	Length (mi.) Width (ft.)	Length (mi.) Width (ft.) (increase in HUTF; ft^2)	(increase in

Total Net Road Surface Area (ft^2)		(183,739)
Total 2022 Net Miles of Road Adjustments	(1.240)	

Total Network (Square ft; from 2021 report)81,866,669Percent Change-0.22%Total Network (Square ft, 2022)81,682,930

Total Network (Miles; 2021 HUTF)631.495Percent Change-0.20%Total network miles for 2022 HUTF report630.255

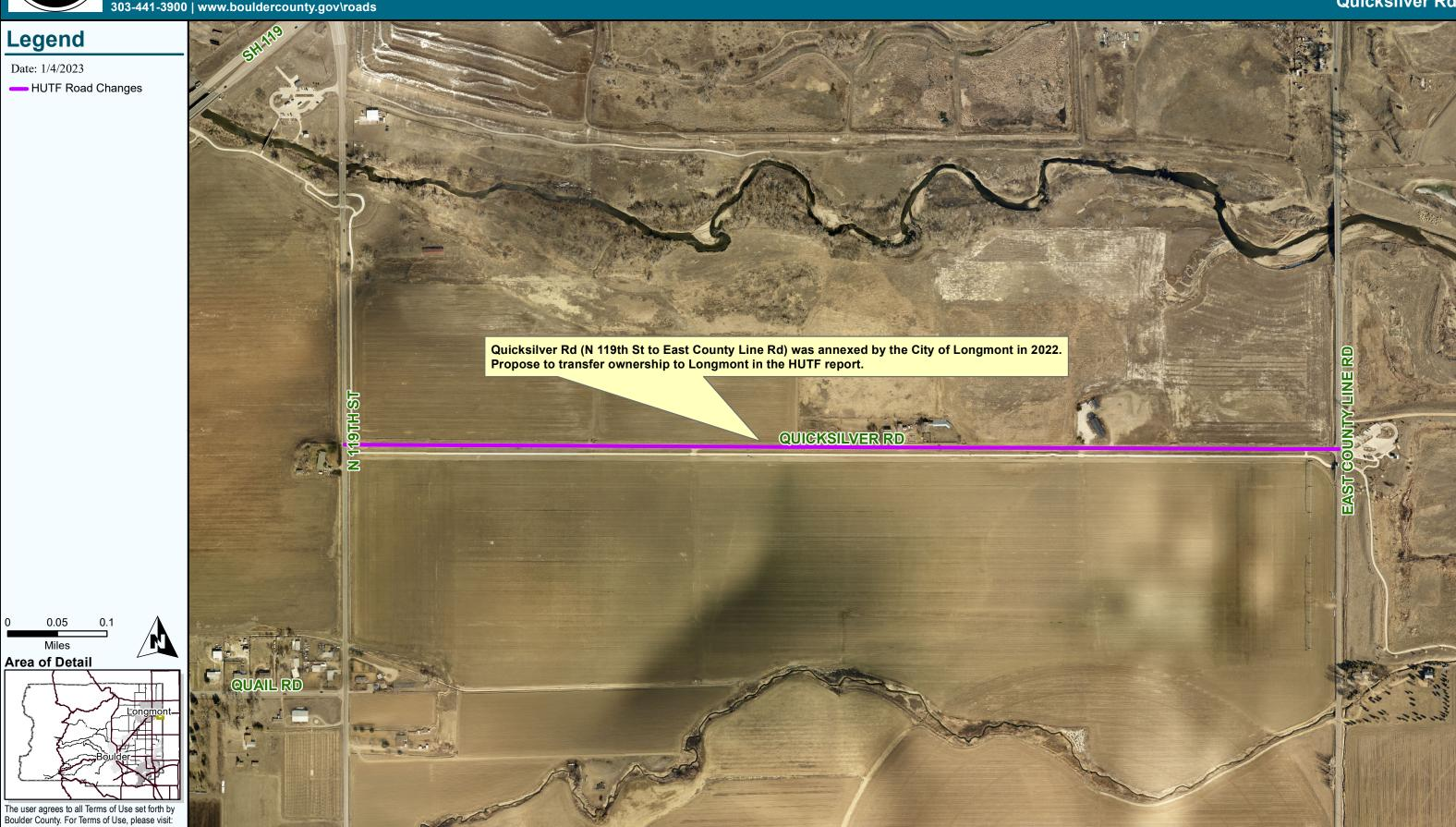



www.bouldercounty.org/mapdisclaimer

# **Proposed HUTF Changes**

2022 HUTF Report (Boulder County and City of Longmont)

Quicksilver Rd





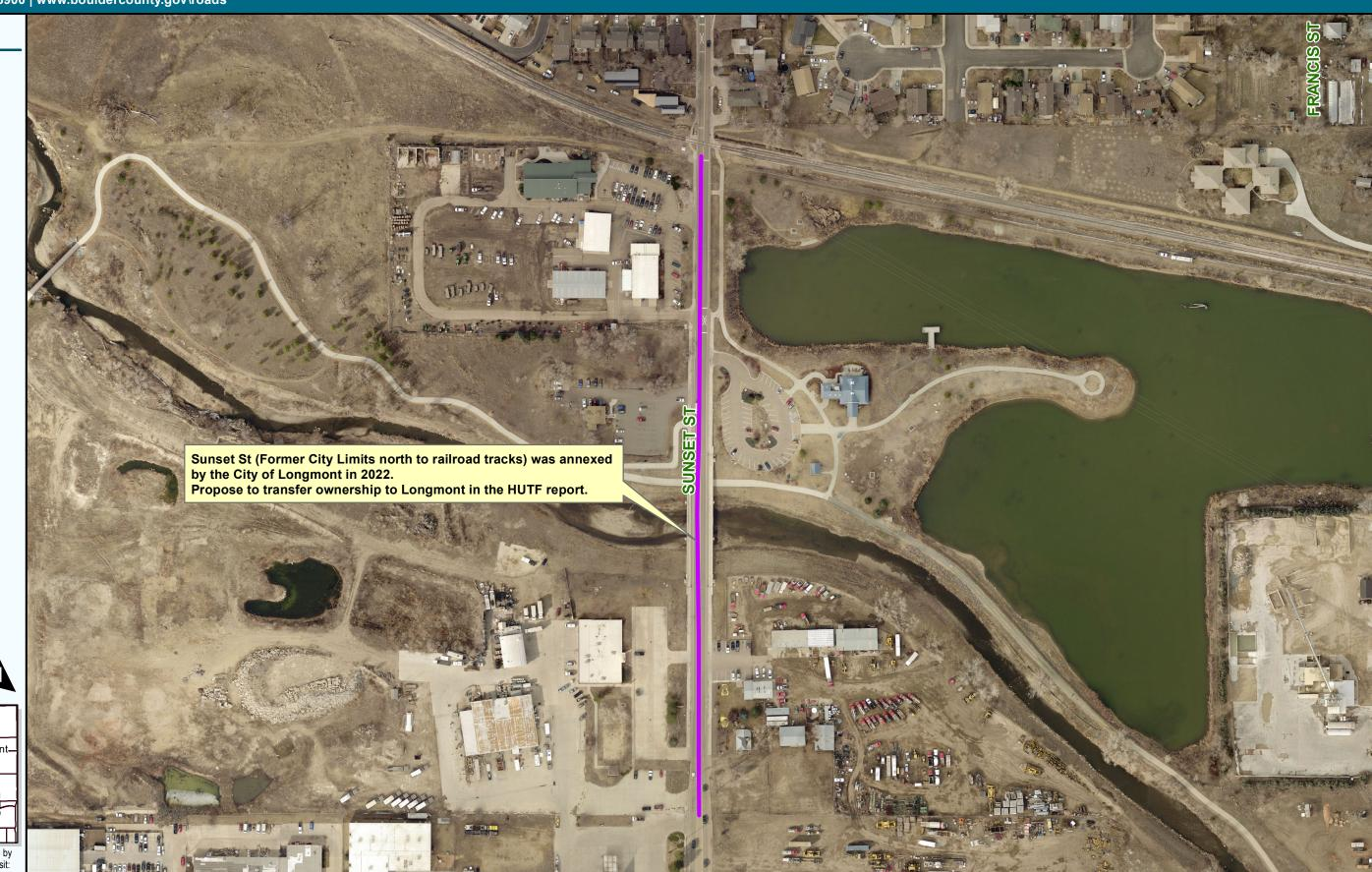
# **Proposed HUTF Changes**

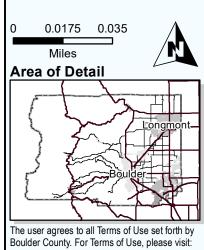
2022 HUTF Report (Boulder County and City of Longmont)
Sunset St

## Legend

Date: 1/4/2023

HUTF Road Changes





www.bouldercounty.org/mapdisclaimer



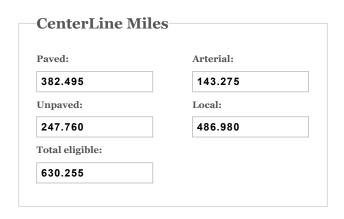
### **WebHUT Local Road Editor**

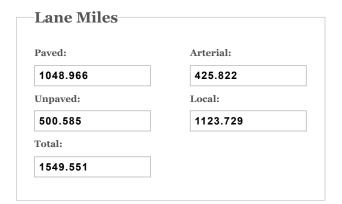
Home Help Resources Contact Us Logoff

## Mileage Statistics & Totals for Boulder Co



**HUTF Eligible** 





Non-eligible

Download signature sheet (pdf)

1 Submit data

Get Adobe Reader





Version 2021.1, Build 7929, Revision 21270 9/16/2021 11:49:00 AM



# Colorado Department of Transportation Boulder Co Signature Sheet

FIPS Code: 013

143.275 miles of arterial streets		
486.980 miles of local streets		
630.255 total miles of H.U.T. eligible stree	ets	
93.750 miles of non H.U.T. eligible stree	ts - Maintained by others	
3.370 miles of non H.U.T. eligible stree	ts - Not maintained	
This mileage is the certified total as of Decer	mber 31, 2022	
I declare under penalty of perjury in the second applicable state or federal laws, that the document are true and complete to the best	statements made on this	The Colorado Department of Transportation can contact the following person with questions regarding this report:
Commissioner	Date	Name Phon
Commissioner	Date	Submit this signed copy with your annual mileage change report the Colorado Department of Transportation.
Commissioner	Date	
Commissioner	Date	
Commissioner	Date	
We are required to inform you that a penal required persuant to section 18-8-503 C.R removal of requirements that certain forms by	.S. 2005, concerning the	